


MIAMI-DADE INTERMODAL CENTERS



Making the Connection For You







STARTING THE PROCESS

◆ In-Depth Study Coordinated with Miami-Dade MPO:



- Documented User Acceptance of Transfers
- Created Guidelines for Intermodal Center Development
- Identified 25 Potential Sites in Miami-Dade County







WHAT'S AN INTERMODAL CENTER?

- ◆ A Connection Point Between Several Modes of Transportation
- **◆ A Safe, Convenient, and Pleasant Place to Transfer**
- ◆ Serves as the "Front Door" to the Transportation Network



◆ A Public Service Effort Coordinated by Multiple Agencies





WHY ARE INTERMODAL CENTERS IMPORTANT?


- ◆ Intermodal Centers Link Different Transportation Modes
- ◆ They Provide Incentive to Use a Variety of Transportation Modes
- Intermodal Centers Can Be a Community Focal Point
- Improves Image and Operations of Public Transportation



MIAMIDADE

Miami-Dade Intermodal Centers






INTERMODAL CENTERS IN OTHER CITIES




MIAMIDADE





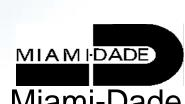






WHAT WILL THEY DO FOR MY COMMUNITY?

- Improve Overall Transportation Operations
- WARDEN STATES
- Coordinate Schedules and Routes Between Metrobus, Metrorail, and Tri-Rail
- ◆ Link Taxis, Airport Shuttles, Cars, Water Taxis, Bicycles, and Pedestrians to Public Transportation



Kimley-Horn and Associates, Inc.



WHAT WILL THEY DO FOR MY COMMUNITY (CONT)



- ◆ Increase MDTA Ridership and Revenue
- **◆** Enhance Aesthetic Value to the Community








INTERMODAL CENTERS IN OTHER CITIES







Intermodal Centers Can Be Safe and Pleasant

Miami-Dade Intermodal Centers





MIAMI TRANSPORTATION POTENTIAL INTERMODAL CENTER SITE






Existing Facilities at a Typical Bus Stop



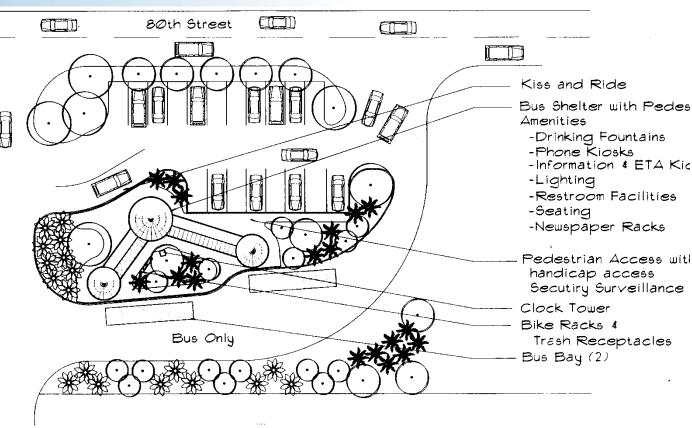




INTERMODAL CENTER POTENTIAL SITE PLAN



MIAMIDADE



Bus Shelter, Phones, Drinking Fountains, Information Kiosks, and Restrooms are Potential Facilities

Miami-Dade Intermodal Centers



Kimley-Horn and Associates, Inc.



WHAT'S THE PLAN?



MIAMIDADE)

Short Range:

- Obtain Funding Through State and Federal Grants
- ◆ Coordinate Location and Design with Community and Officials (TARC, CTAC, etc.)
- ◆ Involve Each Community in Design
- Open 25 Sites in Next 5 Years







WHAT'S THE PLAN?

Long Range:

- ◆ Identify and Implement 25 More Sites Over Next 10 Years
- ◆ Identify New Technology to Assist the Traveling Public at the Intermodal Centers
- Develop Policies to Create Transit-Oriented Communities









WHAT'S THE GOAL?



To Improve Transportation Access and Operations for the Traveling Public in Miami-Dade County

