### LONG RANGE ELEMENT OF THE YEAR 2005

**METRO-DADE TRANSPORTATION PLAN** 

AND

**IMPROVEMENT PRIORITIES** 

METROPOLITAN PLANNING ORGANIZATION DADE COUNTY, FLORIDA



JUNE, 1985 Revised

#### **PREFACE**

The information contained in the "Long Range Element of the Year 2005 Metro Dade Transportation Plan and Improvement Priorities" summarizes the transportation investments proposed for the metropolitan area ground transportation system for the next twenty years. These proposals have resulted from a transportation planning effort begun in 1982 in response to the ongoing federal. state and local requirements that guide the activities of the Metropolitan Planning Organization for the Miami Urbanized Area. The document proposed for adoption represents a synthesis of the source publication containing a detailed description of the technical analysis entitled "Year 2005 Metro-Dade Transportation Plan: 1984 Update". The latter document was published in September 1984, and revised in April 1985.

JUNE

Consistent with the purposes of the Plan, as initially set out by the MPO Board when the updating process was initiated, a phased program has been specified. As a result, the listing of projects contained in this document explicitly indicates the relative priority of the various improvements.

The Long-Range Element recommends a number of highway and transit capacity improvements considered to be necessary to effectively meet transportation needs. The recommended actions are based on an extensive analysis of travel demand and level of transportation service.

A major effort was undertaken to assess the fiscal implications of the Plan. Highway capacity improvements for the twenty year period are estimated to cost about \$770 million of which about \$470 million are for projects on the State Highway System and about \$300 million are for projects on the County Highway System. Proposed rapid transit improvements are estimated to cost \$2,528 million. In addition to the amount of Federal and State funds that may ultimately be allocated for these rapid transit

improvements, substantial local funds will need to be raised as well to support these projects.

During the formal review phases of the source document, a number of official groups and committees scrutinized the draft Plan. The Dade County Citizens Transportation Advisory Committee (CTAC) held eight public workshops during January and February of 1985 throughout various locations in the County, and the Planning Advisory Board and the CTAC jointly conducted a public hearing on February 20, 1985 for the purpose of obtaining official public comment. In addition, each municipality in Dade County was transmitted a copy of the Draft Plan.

As a result of the comments received and subsequently transmitted to staff, the Transportation Planning Council recommended to CTAC and to the PAB a revised Plan including most of the modifications emanating from the public review phase. The same revised Plan is being presented to the Board of the Metropolitan Planning Organization for approval and adoption, at the July 3, 1985 MPO Board meeting.

#### YEAR 2005 METRO-DADE TRANSPORTATION PLAN 1984 UPDATE

#### TRANSPORTATION GOAL

The transportation system in Metropolitan Dade County should be operated, maintained, and improved to:

#### ENSURE THE PROVISION OF AN --

- ECONOMICAL,
  - INTEGRATED, AND
    - BALANCED

#### SYSTEM OF TRANSPORTATION FACILITIES AND SERVICES IN A --

- RATIONAL,
  - \* SENSITIVE, AND
    - EQUITABLE

#### MANNER AS REQUIRED TO --

- EFFICIENTLY AND
   EFFECTIVELY
- MOVE PEOPLE AND GOODS AND ENHANCE THE QUALITY OF LIFE IN THE COMMUNITY.

#### YEAR 2005 METRO-DADE TRANSPORTATION PLAN 1984 UPDATE

#### TRANSPORTATION OBJECTIVES

The following objectives further amplify this goal:

- 1) Service Efficiency and Effectiveness
  Provide safe, reliable, comfortable, convenient, and affordable transportation where it most effectively and efficiently facilitates the movement of people and goods.
- 2) Funding
  Provide an adequate funding base utilizing public and private sources that will assure timely implementation and operation of the most critically needed transportation improvement projects and services. Manage these funds in a prudent manner.
- 3) Service Equity
  Provide equitable transportation services to all groups in the metropolitan population, including elderly, handicapped, and low income citizens.
- 4) Integrated System
  Encourage ease of transfer between modes to transport, including privately provided public transportation, where it improves the functioning of the transportation network. Coordinate public and private transportation resources.
- 5) Fnergy
  Improve and operate the transportation system so as to reduce wateful consumption of energy. Minimize the adverse effects of transportation energy shortages and higher energy prices.
  - 6) Environmental Quality
    Implement transportation projects and services that promote the attainment and maintenance of air, noise, and water quality standards.

MAJOR TRANSIT IMPROVEMENTS RECOMMENDED IN THE LONG-RANGE ELEMENT OF THE YEAR 2005 METRO-DADE TRANSPORTATION PLAN

# TARLE 1 RECOMMENDED PRIORITIES FOR HIGHWAY CAPACITY IMPROVEMENTS METRO-DADE TRANSPORTATION PLAN STATE HIGHWAY SYSTEM

PACHARY	FROM	10	TYPE OF IMPROVEMENT
RICRITY 1 .			•
CENTRAL SECTOR			, ·
SW 7/8 ST.	BRICKELL AVE.	I-95	WIDEN TO 7 LANES
SOUTHWEST SECTOR		•	not phose
DON SHULA EXP.	SW 88 ST.		PARTIAL INTERCHANCE
HEFT	DON SHULA EXP.	SW 152 ST.	WIDEN TO 6 LANES
SN 72 ST.	SE 107 AVE.	HEFT	WIDEN TO 4 LANES
SW 88 ST.	SW 117 AVE.	SW 137 AVE 141	WIDEN TO 6 LANES -6/13213
SW 107 AVE.	Si 40 ST. 50	SW 88 ST.	WIDEN TO 4 LANES 6113 744 par
WEST SECTOR	The second secon	1 _ 7/am -	
	PALMETTO EXP.	NW 87 AVE.	WIDEN TO 6 LANES
HEFT	NW 41 ST.	Contraction of the Contraction o	PARTIAL INTERCHANGE #6151837
PALMETTO EXP.	NW 25 ST.	and a second	INTERCHANGE ~
SW 7/8 ST.	1-95	SW 27 AVE.	WIDEN TO 7 LANES >
NW 36 ST.	NW 57 AVE.	NW 72 AVE. 17 AV	WIDEN TO 6 LANES - 6/1/3235
NW 42 AVE. RAMPS	NW 20 ST.	ATRPORT EXP.	NEW 4-LANE RAMPS
NW 72 AVE.	NW 7 ST.	NW 12 ST.	NEW 6-LANE ROAD
SW 72 ST.	HEFT	SW 127 AVE.	WIDEN TO 4 LANES
97:highpri		-]-	

FACILITY	FROM	70	TYPE OF IMPROVEMENT
PRIORITY 1 (CONT.)			
SW 107 AVE	SW 24 ST.	SW 40 ST.	WIDEN TO 4 LANES 6113744 PM
NORTHWEST SECTOR		A STATE STATE STATE OF THE PARTY OF THE PART	
PALMETTO EXP.	W 103 ST. + 122	1-75	WIDEN TO 8 LANES 61/3290 part 61/3604 part
<b>CI-75</b>	PALMETTO EXP.	BROWARD COUNTY LINE	NEW 8-LANE EXP 614-18-2
NW 119 ST.	NJ 42 AVE.	NW 72 AVE.	WIDEN TO 4 LANES
NW 135 ST.	NW 27 AVE.	NW 32 AVE.	WIDEN TO 6 LANES'
NORTHEAST SECTOR		`	, , , , , , , , , , , , , , , , , , ,
(1-95	DOLPHIN EXP.	AIRPORT EXP.	WIDEN TO 10 LANES - 6141774
1-95	W 34 SI.		ACCESS IMPROVEMENTS
<b>1-95</b>	NW 135 ST.	COLDEN GLADES	WIDEN TO 10 LANES 6/4/777 pa
1-95	GOLDEN GLADES	broward county line	ADD HOV LANES 6 14778 por 8147861
BISCAYNE BLVD.	NE 183 ST. (Music Goln)	NE 192 ST.	WIDEN TO 6 LANES
MIANI BEACH SECTOR	·		·
HE 163 CAUSEWAY	BISCAYNE BLVD.	COLLINS AVE.	WIDEN TO 8 LANES
PRIORITY 2			
SOUTHWEST SECTOR			•••
CIFFT	SW 88 ST.	DON SHULA EXP.	WIDEN TO 6 LANES .
·	AT SW 120 ST. SW 152 ST.	CARIBBEAN BLVD.	Interchange Widen to 6 lanes
PALMEITO EXP.	SW 56 ST.	SW 88 ST.	WIDEN TO 6 LANES - 6113684
SN 57 AVE.	SW 40 ST.	US 1	. WIDEN TO 4 LANES
97:highpri		-2	

X
0 5

JERUY.	FROM	10	Type of improvement
ORITY 2 (CONT.)		-	
WEST SECTOR	. <b>5</b> ∿	ves partial	#6151846
CHEFT	DOLPHIN EXP.	SW 40 ST.	WIDEN TO 6 LANES
TIDA	SW 72 ST.	and the second s	INTERCHANGE
· SW 8 ST.	PALMETTO EXP.	SW 127 AVE.	WIDEN TO 6 LANES
NW 27 AVE.	DOLPHIN EXP.	NW 36 ST.	WIDEN TO 6 LANES
SW 40 ST.	SW 87 AVE.	HEFT	WIDEN TO 6 LANES 6/1323
. NW 42 AVE, RAMPS	DOLPHIN EXP.	NW 20 St.	NEW 4-LANE RAMPS
SW 57 AVE.	SW 8 ST.	SW 40 ST. Partial	WIDEN TO 4 LANES
NW 72 AVE. NJ 72 AVE.	FLAGLER ST. NW 12 ST.	NW 7 ST. NW 74 ST.	WIDEN TO 6 LANES WIDEN TO 6 LANES
NORTHWEST SECTOR -	•		
GRATIGNY PANY.	NW 27 AVE.	PALMETTO EXP.	NEW 6-LANE EXP. 4112993
HEFT	NW 57 AVE.		INTERGRANCE
SUNSHINE PKWY.	COLDEN GLADES .	NW 199 ST	WIDEN TO 6 LANES STATES
Sunshine Proy.	NW 199 ST. NW 199 ST.	BROWARD COUNTY LINE	INTERCHANGE WIDEN TO 8 LANES
			•
NW 27 AVE	NW 36 ST.	AIRPORT EXP.	WIDEN TO 6 LANES
NJ 42 AVE.	AIRPORT EXP.	NW 79 ST.	WIDEN TO 6 LANES
IN 57 AVE.	GRATIGNY PKWY.	PALMETTO EXP.	WIDEN TO 6 LANES
MY 57 AVE.	PALMETTO EXP.  NW 183 ST.	NW 183 ST. BROWARD COUNTY LINE	WIDEN TO 6 LAVES WIDEN TO 4 LANES

		are and	
FACILITY	FROM	70	TYPE OF IMPROVEMENT
PRIORITY 2 (CONT.)		~	
NW 103 ST.	NW 37 AVE.	NW 57 AVE.	WIDEN TO 6 LANES
NORTHEAST SECTOR	NE 123 =		: :3370
BISCAYNE BEVO	NE 125 ST	NE 151 ST.	WIDEN TO 6 LANES - 6113373
BISCAME HAVD	NE 151 ST.	NE_203 ST.	WIDEN TO 6 LANES C113371 part WIDEN TO 6 LANES C113371 part WIDEN TO 6 LANES 6113605
BISCAYNE BLVD.	NE 203 ST.	BROWARD COUNTY LINE	WIDEN TO 6 LANES 6113605
NE 183 ST.	1-95	BISCAYNE BLVD.	WIDEN TO 6 LANES
PRIORITY 3	•		need opened
SOUTHWEST SECTOR	?		·
US 1	SW 177 AVE. C-111	MONROE COUNTY LINE	WIDEN TO 4 LANES - 6/13533
QUAIL ROOST DRIVE	US 1	HFFT (17) 1778m	WIDEN TO 4 LANES = 61/3760 part
SW 27 AVE.	SW 8 ST.	US 1	WIDEN TO 6 LANES
SW 87 AVE.	SW 88 ST.	US 1	WIDEN TO 4 LANES 🥏
WEST SECTOR		•	<del>.</del>
DOLPHIN EXP.	NW 42 AVE.	NW 87 AVE.	WIDEN TO 8 LANES
PALMETTO EXP.	DOLPHIN EXP MW25	US 27	WIDEN TO 10 LANES < 1/3758
NW 27 AVE.	FLAGLER ST.	DOLPHIN EXP.	WIDEN TO 6 LANES - 61/3 837
SN 27 AVE.	FLAGLER ST.	SW 8 ST.	WIDEN TO 6 LANES
SW 72 ST.	HEFT	SW 127 AVE.	WIDEN TO 6 LANES

ACHAIN	FROM	70	TYPE OF IMPROVEMENT
LIORITY 3 (CONT.)		-	
NORTHWEST SECTOR			
PALMETTO EXP	. US 27	NW 103 ST.	WIDEN TO 10 LANES -
US 27	AHRPORT EXP. (SR112)	PAINETTO EXP.	WIDEN TO 6 LANES 6 1/368/
NW 36 ST.	RW 7 AVE.	NW 12 AVE.	WIDEN TO 4 LANES! 6113705 por
(NV 135_ST	W 7 AVE.	NW 22 AVE.	WIDEN TO 6 LANES C113759
NORTHEAST SECTOR	3	· State of the sta	
NW 36 ST.	MIAMI AVE.	NW 7 AVE.	WIDEN TO 4 LANES 6113785
NW 135 ST.	I-95	NW 7 AVE.	WIDEN TO 6 LANES (113759)
LIORITY 4	The state of the s	and the second s	
SOUTHWEST SECTOR			
DON SHULA EXP.	SW 112 ST.	HEFT	WIDEN TO 6 LANES
HEFT	DON SHULA EXP.	SW 152 ST.	WIDEN TO 8 LANES
SW 88 ST.	SW 137 AVE.	SW 147 AVE.	WIDEN TO 6 LANES 6113230 POR
SW 112 ST.	US 1	SW 97 AVE.	WIDEN TO 4 LANES
WEST SECTOR			
DOLPHIN EXP.	NW 97 AVE.		INTERCHANGE ,
Harr	NW 74 ST.		PARTIAL INTERCHANCE
HEFT	W 106 ST.		PARTIAL INTERCHANCE 6151840

FACHLITY	FROM	10	TYPE OF IMPROVEMENT
PRIORITY 4 (CONT.)		-	
NW 107 AVE.	FLAGLER ST.	DOLPHIN EXP.	WIDEN TO 6 LANES
SW 107 AVE	flagler st.	SW 8 ST.	WIDEN TO 6 LANES
NORTHWEST SECTOR			
NW 27 AVE.	NW 79 ST.	NV 103 ST.	WIDEN TO 6 LANES
NW 42 AVE.	NW 79 ST.	NW 103 ST.	WIDEN TO 6 LANES
NW 57 AVE.	NW 183 ST.	BROWARD COUNTY	WIDEN TO 6 LANES 61/3606
v.s. 27	NW 57 AVE.	AIRPORT EXP.	WIDEN TO 6 LANES

FACILITY	FROM	10	TYPE OF IMPROVEMENT
PRIORITY 3 (CONT.)			
NV 7 ST.	1-95	NW 12 AVE.	WIDEN TO 4 LANES
NW 17 AVE.	DOLPHIN EXP.	NW 36 ST.	WIDEN TO 4 LANES
NW 32/37 AVE.	NW 21 ST.	RIVER RD.	NEW 4-LANE BRIDGE
SW 56 ST.	SW 127 AVE.	SW 137 AVE.	WIDEN TO 4 LANES
SW 72 ST.	SW 127 AVE.	SW 137 AVE.	WIDEN TO 6 LANES
NORTHWEST SECTOR			
NW 17 AVE. NW 17 AVE.	NW 36 ST. NW 79 ST.	AIRPORT EXP. NW 135 ST.	WIDEN TO 4 LANES WIDEN TO 4 LANES
PRIORITY 4	<del> </del>	<del>·</del>	
SOUTHWEST SECTOR			
FRANJO ROAD EXT.	US 1 OLD CUTLER ROAD	SW 184 ST. SW 87 AVE.	WIDEN TO 4 LANES NEW 4-LANE ROAD
SW 77 AVE.	OLD CUTLER ROAD	SW 216 ST.	NEW 4-LANE ROAD
SH 102 AVE.	SW 136 ST.	SW 152 ST.	NEW 2-LANE BRIDGE
SW 104 ST. SW 104 ST.	HEFT SW 147 AVE.	SW 137 AVE. SW 167 AVE.	WIDEN TO 6 LANES WIDEN TO 4 LANES
SW 117 AVE. SW 117 AVE.	SW 152 ST. SW 184 ST.	SW 184 ST. US 1	NEW 4-LANE ROAD WIDEN TO 4 LANES
SW 120 ST.	SW 127 AVE.	SW 137 AVE.	WIDEN TO 4 LANES

FACILITY	FROM	10	TYPE OF IMPROVPMENT
PRIORITY 4 (CONT.)			
SW 127 AVE.	SW 88 ST.	SW 136 ST.	NEW 4-LANE ROAD
SN 136 ST.	SW 102 ST.	SW 117 AVE.	NEW 2-LANE BRIDGE
SW 147 AVE. .SW 147 AVE.	SW 88 ST. SW 104 ST.	SW 96 ST. SW 120 ST.	NEW 4-LANE ROAD WIDEN TO 4 LANES
SW 157 AVE.	SW 88 ST.	SW 104 ST.	NEW 4-LANE ROAD.
SW 167 AVE.	SW 88 ST.	SW 104 ST.	NEW 2-LANE ROAD
SW 184 ST.	OLD CUTLER ROAD	FRANJO RD.	WIDEN TO 4 LANES
SN 216 ST. SW 216 ST. EXT.	SI 77 AVE. OLD CUTLER ROAD	OLD CUITLER ROAD HEFT	NEW 4-LANE ROAD WIDEN TO 6 LANES
SW 280 ST.	SW 137 AVE.	HEFT	NEW 2-LANE ROAD
WEST SECTOR			
1 12 ST.	NW 87 AVE.	NW 107 AVE.	NEW 4-LANE ROAD
SW 24 ST. SW 24 ST.	SW 127 AVE. SW 137 AVE.	SW 137 AVE. SW 147 AVE.	WIDEN TO 4 LANES NEW 2-LANE ROAD
NW 25 ST.	NW 107 AVE.	HEFT	WIDEN TO 4 LANES
NV 41 ST. NW 41 ST.	PALMETTO EXP. NW 87 AVE.	NW 87 AVE. HEFT	WIDEN TO 6 LANES WIDEN TO 4 LANES
SW 42 ST.	SW 147 AVE.	SW 157 AVE.	NEW 2-LANE ROAD
SN 56 ST. SN 56 ST. SW 56 ST.	SW 137 AVE. SW 152 AVE. SW 157 AVE.	SW 152 AVE. SW 157 AVE. SW 167 AVE.	NUMBER TO 4 LANES NEW 4-LANE ROAD NEW 2-LANE ROAD
IW 58 ST.	₩ 97 AVE.	HEFT	WIDEN TO 4 LANES

## TABLE 2 RECOMMENDED PRIORITIES FOR HIGHWAY CAPACITY IMPROVEMENTS METRO-DADE TRANSPORTATION PLAN COUNTY HIGHWAY SYSTEM

ACHAIN	FROM	10	TYPE OF IMPROVEMENT
RIORITY 1 · .	-		•
CENTRAL SECTOR		•	
MIAMI AVE.	FLACLER ST.	SW 7/8 AVE.	NEW 6-LANE BRIDGE
PORT BLVD.	BISCAYNE BLVD.	PORT	NEW 4-LANE BRIDGE
RICKENBACKER CSCY.	I-95	KEY BISCAYNE	WIDEN TO 5 LANES
SW 2 AVE.	FLAGLER ST.	SW 7/8 ST.	NEW 4-LANE BRIDGE
SOUTHWEST SECTOR			
SW 17 AVE.	SW 8 ST.	US 1	WIDEN TO 4 LANES
SW 56 ST. SW 56 ST.	SW 57 AVE. SW 112 AVE.	SW 87 AVE. HEFT	WIDEN TO 4 LANES WIDEN TO 4 LANES
SW 67 AVE.	SW 40 ST.	SW 88 ST.	WIDEN TO 4 LANES
SW 72 AVE.	SW 72 ST.	SW 80 ST.	WIDEN TO 4 LANES
SW 104 ST.	HEFT	SW 137 AVE.	WIDEN TO 4 LANES
SW 117 AVE.	SW 72 ST.	SW 104 ST.	WIDEN TO 4 LANES
SW 137 AVE.	SW 88 ST.	SW 152 ST.	WIDEN TO 4 LANES
SW 184 ST.	US 1	SW 127 AVE.	WIDEN TO 4 LANES
WEST SECTOR			•
FLAGLER ST.	W. 87 AVE. W. 116 AVE.	W. 116 AVE. HEFT	WIDEN TO 6 LANES WIDEN TO 4 LANES



FACILITY	FROM	70	TYPE OF IMPROVEMENT
PRIORITY 1 (CONT.)			
NW 25 ST.	NW 72 AVE.	NW 107 AVE.	WIDEN TO 4 LANES
SN 42 ST.	SW 122 AVE.	SW 137 AVE.	WIDEN TO 4 LANES
SW 56 ST.	HEFT	SN 127 AVE.	WIDEN TO 4 LATES
SW 67 AVE.	FIAGLER ST.	SW 40 ST.	WIDEN TO 4 LANES
SW 72 ST. SW 72 ST.	SW 127 AVE. SW 137 AVE.	SW 137 AVE. SW 147 AVE.	WIDEN TO 4 LANES WIDEN TO 4 LANES
MJ 87 AVE. NW 87 AVE.	DOLPHIN EXP. NW 41 ST.	NW 41 ST. NW 58 ST.	WIDEN TO 6 LANES WIDEN TO 4 LANES
SW 137 AVE.	SW 8 ST.	SW 42 ST.	NEW 2-LANE ROAD
NORTHWEST SECTOR			
NW 22 AVE.	AIRPORT EXP.	NW 103 ST.	WIDEN TO 6 LANES
NW 37/42 AVE. NW 37 AVE.	NW 42 AVE. PALMETTO EXP.	PALMETTO EXP. BROWARD COUNTY LINE	NEW 4-LANE ROAD WIDEN TO 4 LANES
NW 67 AVE.	PALMETTO EXP.	BROWARD COUNTY LINE	WIDEN TO 4 LANES
NW 92/97 AVE.	US 27	I-75	NEW 4-LANE ROAD
M 183 ST. NW 183 ST.	NW 77 AVE. NW 87 AVE.	NW 87 AVE. 1-75	WIDEN TO 4 LANES NEW 4-LANE ROAD
NV 199 ST. NV 199 ST. NW 199 ST.	SUNSHINE PKWY. NW 27 AVE. NW 47 AVE.	NW 27 AVE. NW 47 AVE. NW 57 AVE.	NEW 7-LANE ROAD WIDEN TO 4 LANES NEW 4-LANE ROAD
NORTHEAST SECTOR			( . 10/
. NW 199 ST.	US 441	SUNSHINE PKWY.	WIDEN TO 5 LANES \ \(\forall^{\rho}\)

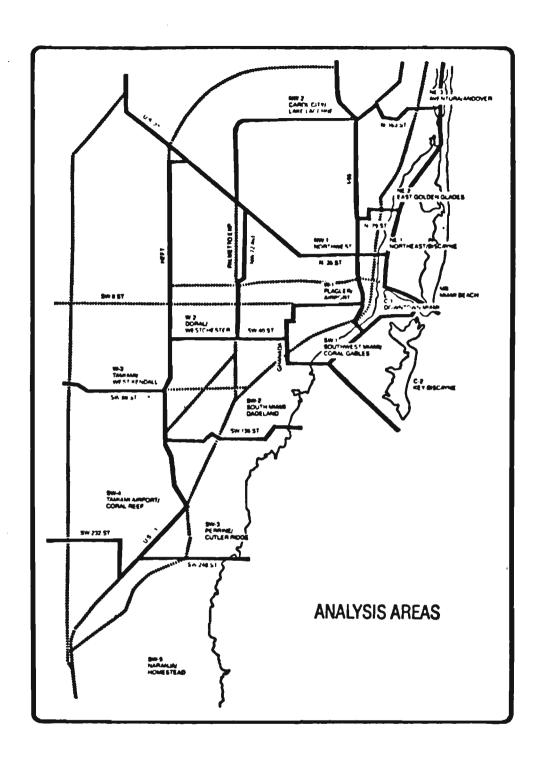
97:highpri

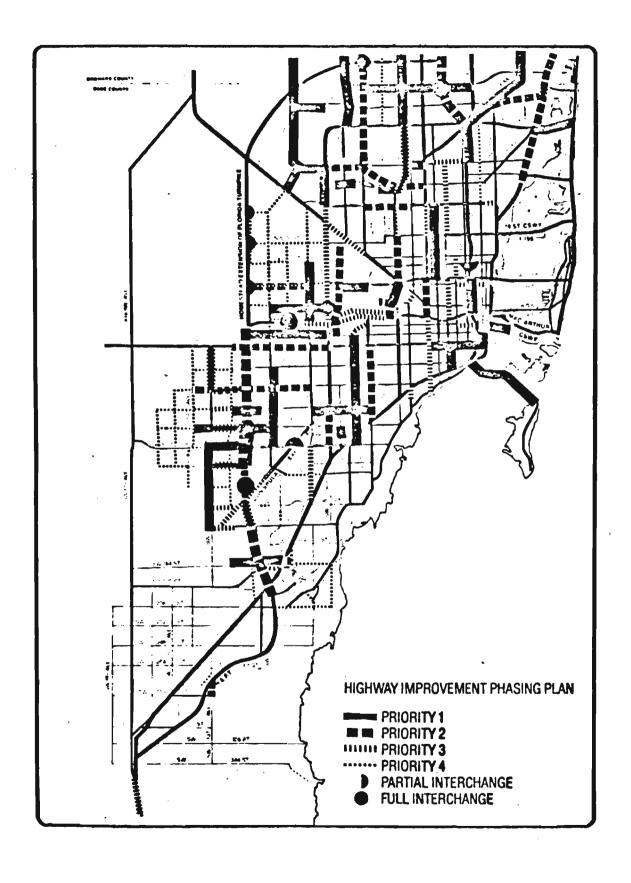
-8-

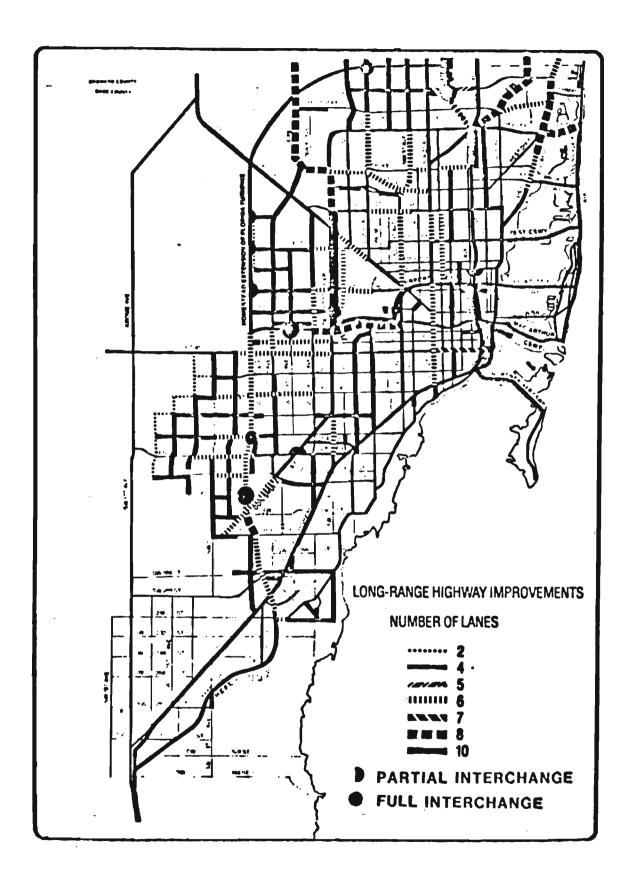
FACILITY	FROM	то	TYPE OF IMPROVEMENT
PRIORITY 2		-	
SOUTHWEST SECTOR			
SW 137 AVE	HEFT	SW 288 ST.	WIDEN TO 4 LANES
SW 184 ST.	FRANJO RD.	us 1	WIDEN TO 4 LANES
WEST SECTOR			•
NW 20 ST.	NW 42 AVE.	AIRPORT'	WIDEN TO 8 LANES
NW 41 ST.	NW 87 AVE.	HEFT	NEW 2-LANE ROAD
SN 42 ST. SN 42 ST.	HEFT SW 137 AVE.	SW 137 AVE. SW 147 AVE.	WIDEN TO 6 LANES NEW 4-LANE ROAD
RIORITY 3			-
SOUTHWEST SECTOR			
DON SHULA EXP.	HEFT	SW 152 ST.	NEW 6-LANE ROAD
SV 27 AVE.	US 1	BAYSHORE DR.	WIDEN TO 4 LANES
SW 37 AVE.	US 1	GRAND AVE.	WIDEN TO 4 LANES
SW 136 ST.	DON SHULA EXT.	SW 137 AVE.	NEW 4-LANE ROAD
SW 152 ST.	SW 122 AVE.	SW 137 AVE.	WIDEN TO 4 LANES
WEST SECTOR			
PERIMETER RD.	NJ 20 ST.	NW 72 AVE.	WIDEN TO 4 LANES
TAMIAMI CANAL RD.	NW 57 AVE.	NW 67 AVE.	WIDEN TO 4 LANES

FACILITY	FROM	10	TYPE OF IMPROVEMENT
PRIORITY 4 (CONT.)			
SW 72 ST. SW 72 ST.	SW 147 AVE. SW 154 AVE.	SW 154 AVE. SW 167 AVE.	WIDEN TO 4 LANES NEW 4-LANE ROAD
	PALMETTO EXP. NW 87 AVE.	NW 87 AVE. HEFT	WIDEN TO 6 LANES NEW 4-LANE ROAD
NW 87 AVE.	NW 58 ST.	US 27	NEW 4-LANE ROAD
NW 97 AVE.	FOUNTAINBLEAU BLVD.	NW 74 ST.	NEW 4-LANE ROAD
NW 106 ST.	NJ 107 ST.	HEFT	NEW 4-LANE ROAD
NV 107 AVE. 1W 107 AVE.	NW 25 ST. NW 41 ST.	NW 41 ST. US 27	WIDEN TO 4 LANES , NEW 4-LANE ROAD
NJ 117 AVE.	NW 58 ST.	NW 106 ST.	NEW 2-LANE ROAD
SN 127 AVE. SN 127 AVE. SW 127 AVE.	SW 8 ST. SW 56 ST. SW 72 ST.	SW 56 ST. SW 72 ST. SW 88 ST.	WIDEN TO 4 LANES NEW 4-LANE ROAD WIDEN TO 4 LANES
SW 137 AVE.	SW 8 ST.	SW 42 ST.	WIDEN TO 4 LANES
SW 147 AVE. SW 147 AVE. SW 147 AVE.	SW 8 ST. SW 42 ST. SW 56 ST.	SW 42 ST. SW 56 ST. SW 88 ST.	NEW 2-LANE ROAD NEW 4-LANE ROAD WIDEN TO 4 LANES
SW 157 AVE. SW 157 AVE.	SW 42 ST. SW 56 ST.	SW 56 ST. SW 88 ST.	NEW 2-LANE ROAD NEW 4-LANE ROAD
SW 167 AVE.	SW 56 ST.	SW 88 ST.	NEW 2-LANE ROAD
NORTHWEST SECTOR			
NW 37/42 AVE.	NW 42 AVE.	PALMETTO EXP.	WIDEN TO 6 LANES

FACILITY	FROM	10	TYPE OF IMPROVEMENT
PRIORITY 4 (CONT.)			
NW 47 AVE.	PALMETTO EXP.	BROWARD COUNTY LINE	WIDEN TO 4 LANES
NW 199 ST	NW 57 AVE.	NW 67 AVE.	WIDEN TO 4 LANES
NORTHEAST SECTOR	•		
MIAMI AVE.	N. 103 ST.	N. 163 ST.	WIDEN TO 4 LANES





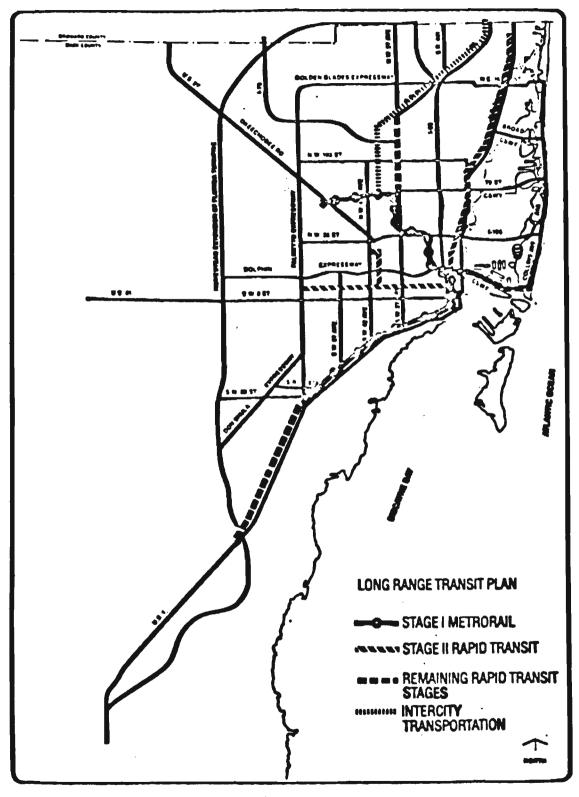


MAJOR TRANSIT IMPROVEMENTS RECOMMENDED IN THE LONG-RANGE ELEMENT OF THE YEAR 2005 METRO-DADE TRANSPORTATION PLAN

### TARLE 3 RECOMMENDED PRIORITIES FOR MAJOR TRANSIT IMPROVEMENTS METRO-DADE TRANSPORTATION PLAN

#### FACILITY

FACILITY	FROM	10	TYPE OF IMPROVEMENT
PHASE II	•.		•
CENTRAL SECTOR			•
METROMOVER METROMOVER RAPID TRANSIT RAPID TRANSIT	I OOP LOOP DOWNTOWN DOWNTOWN	BRICKELL CORRIDOR OMNI CORRIDOR WEST CORRIDOR NORTHEAST CORRIDOR	METROMOVER LEG METROMOVER LEG TO BE DEFINED TO BE DEFINED
WEST SECTOR			
RAPID TRANSIT	DOWNTOWN	AIRPORT/PALMETTO EXP.	TO BE DEFINED
NORTHEAST SECTOR			
RAPID TRANSIT	DOWNTOWN	NE 192 ST.	TO BE DEFINED
REMAINING STAGES			
CENTRAL SECTOR			
RAPID TRANSIT	DOWNTOWN	CENTRAL MIAMI BEACH	TO BE DEFINED
SOUTHWEST SECTOR			
RAPID TRANSIT	DADELAND	CUILER RIDGE	TO BE DEFINED
NORTHWEST SECTOR			`` `
RAPID TRANSIT	PHASE I LINE	NW 135 ST.	TO BE DEFINED
MIANI BEACH SECTOR			
- RAPID TRANSIT	DOWNTOWN	CENTRAL MIAMI BEACH	TO BE DEFINED
97:highpri		-17-	



\* The Alternative Analyzes Study will examine alternatives between NW 7th Avenue and Biscayne Blvd.

